
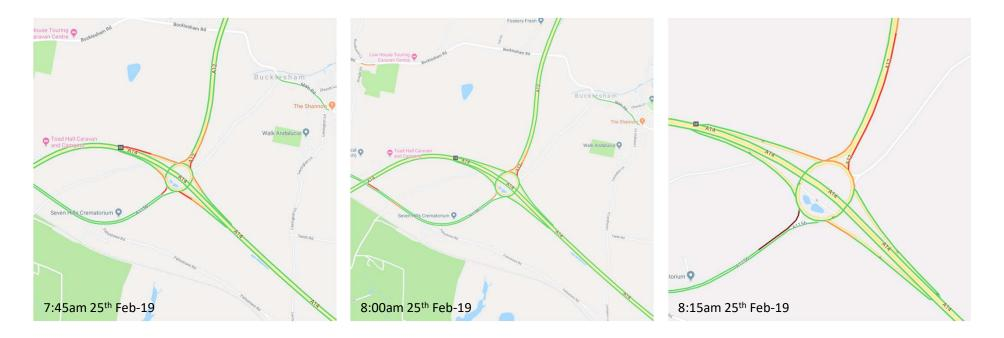
Kelsale cum Carlton Sizewell C Stage 3 Response

Appendix A Indicative Traffic Maps 7:00am to 9:00am period



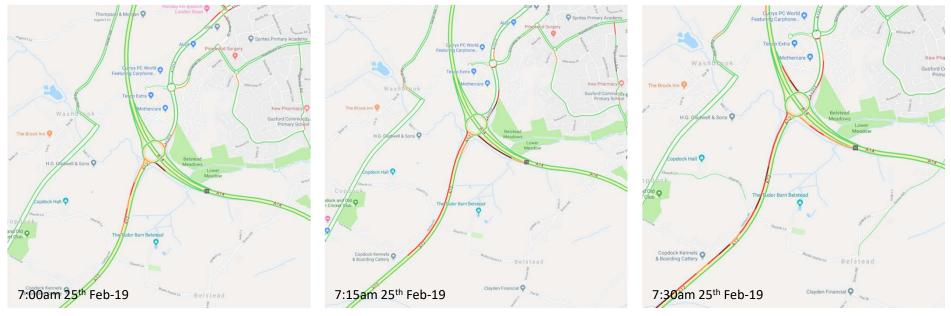
A14-J58 with the A12 - Traffic Flow 7:00am to 8:15am February $25^{th}\,2019$

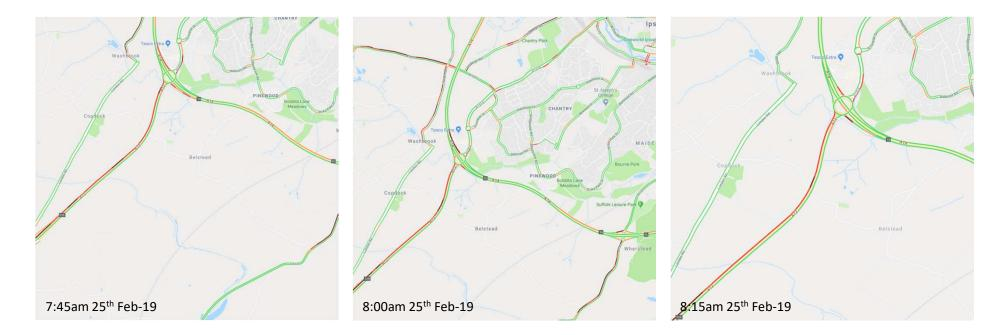




A14-J58 with the A12 - Traffic Flow 8:30am to 9:00am February 25th 2019 (Above)

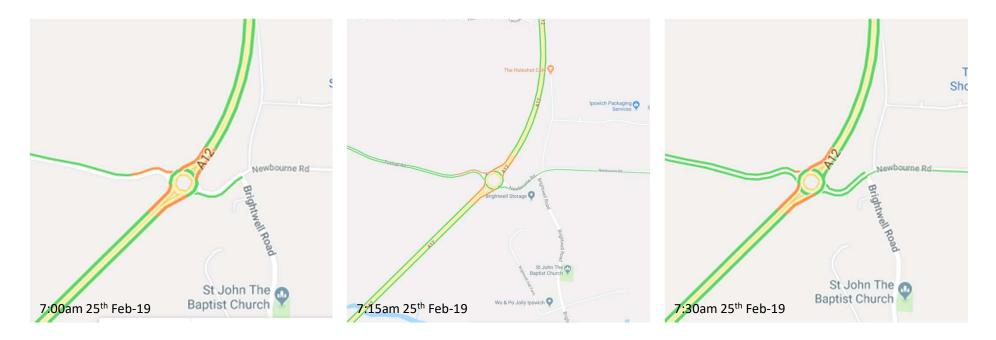
Copdock - Traffic Flow 7:00am to 7:30am February 25th 2019 (Below)



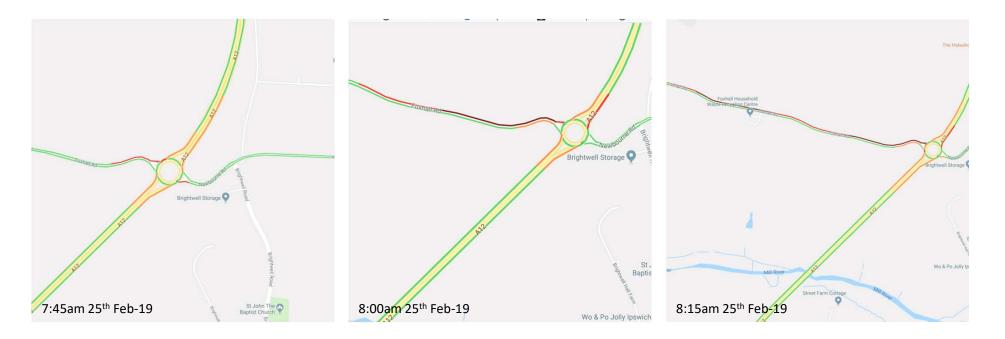


Copdock - Traffic Flow 7:45am to 9:00am February 25th 2019





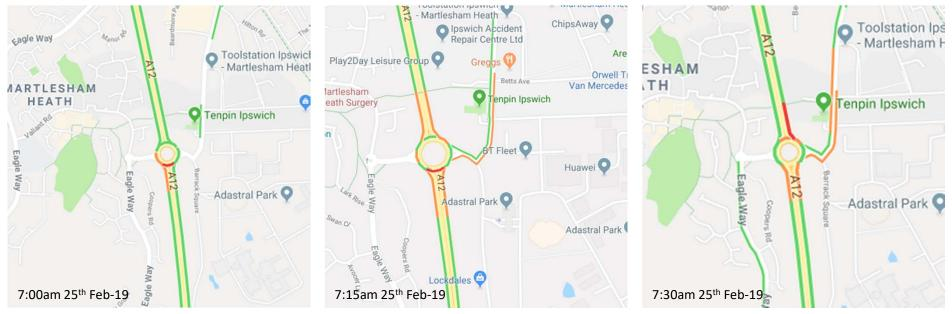
Foxhall roundabout - Traffic Flow 7:00am to 8:15am February 25th 2019

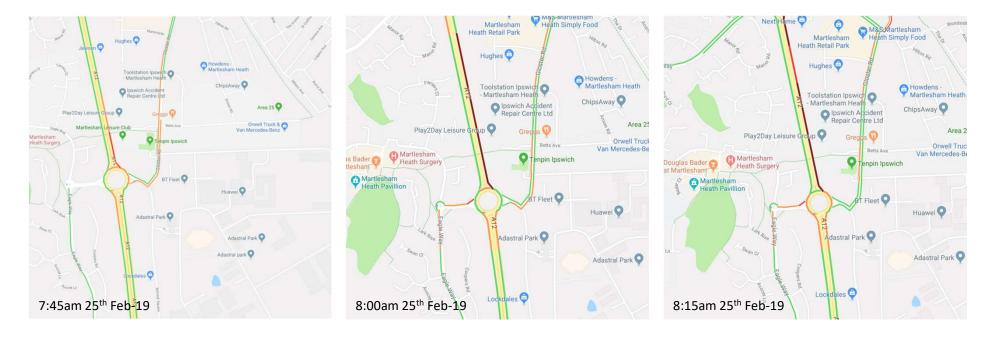




Foxhall roundabout - Traffic Flow 8:30am to 9:00am February 25th 2019 (Above)

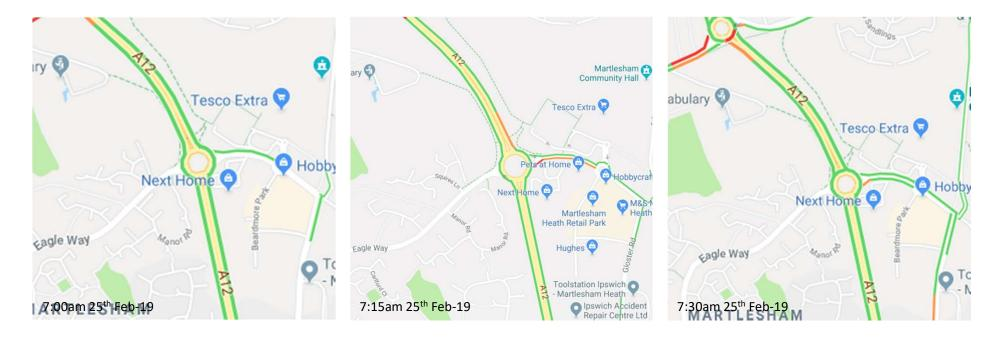
Adastral roundabout - Traffic Flow 7:00am to 7:30am February 25th 2019 (Below)



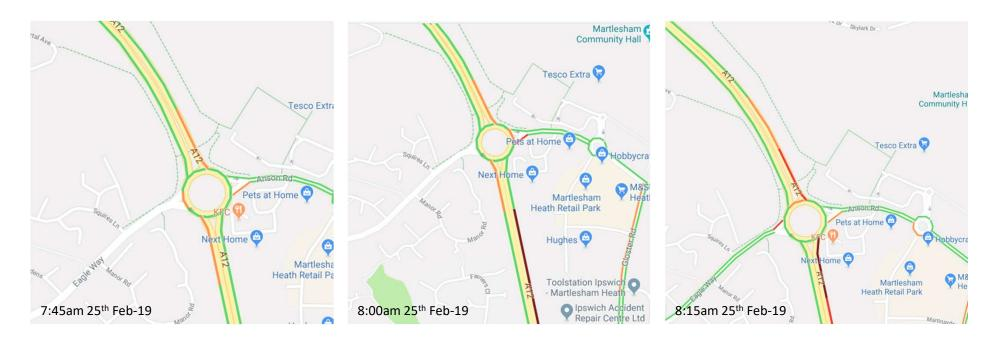


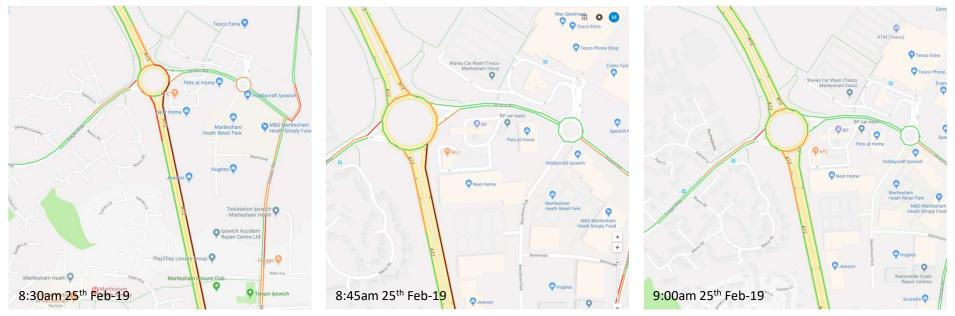
Adastral roundabout - Traffic Flow 7:45am to 9:00am February 25th 2019





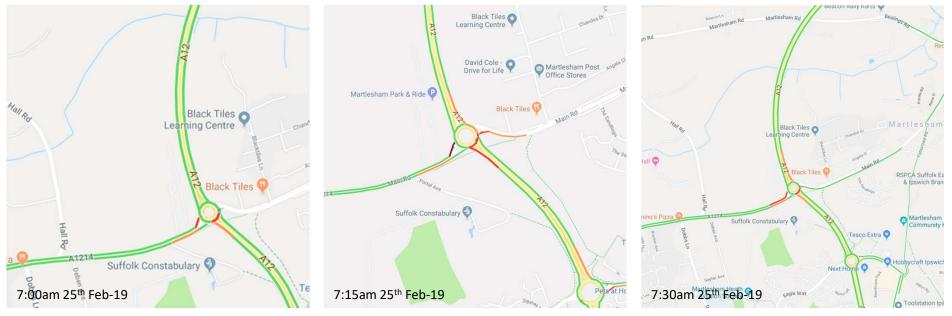
Tesco Roundabout - Traffic Flow 7:00am to 8:15am February 25th 2019





Tesco roundabout - Traffic Flow 8:30am to 9:00am February 25th 2019 (Above)

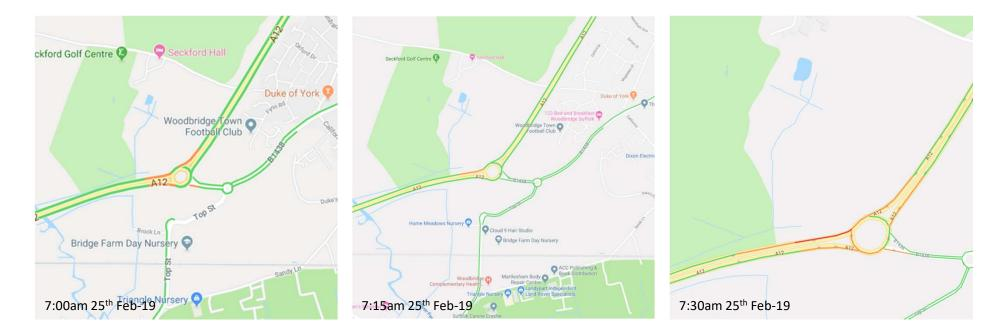
Martlesham P&R roundabout - Traffic Flow 7:00am to 7:30am February 25th 2019 (Below)



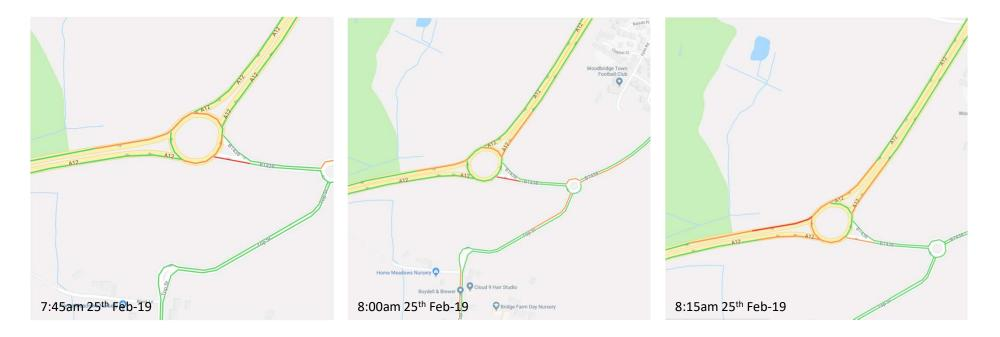


Martlesham P&R roundabout - Traffic Flow 7:45am to 9:00am February 25th 2019 (Below)





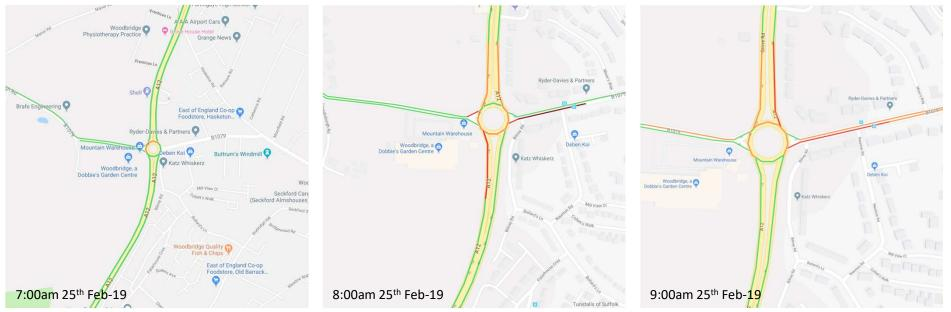
Woodbridge South - Traffic Flow 7:00am to 8:15am February 25th 2019





Woodbridge South - Traffic Flow 8:30am to 9:00am February 25th 2019 (Above)

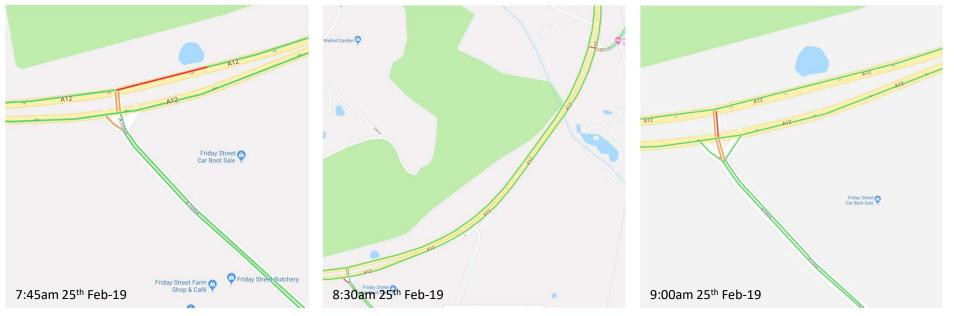
Woodbridge Garden Centre - Traffic Flow 7:00am to 9:00am February 25th 2019 (Below)

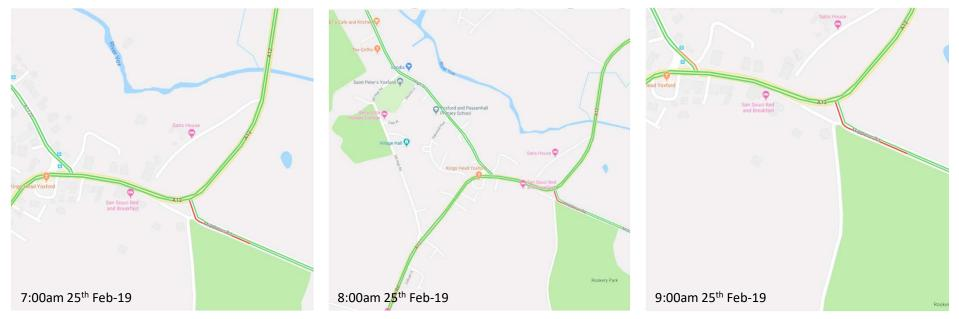




Woodbridge North - Traffic Flow 7:00am to 9:00am February 25th 2019 (Above)

Friday Street - Traffic Flow February 25th 2019 (Below)





Yoxford B1122 - Traffic Flow February 25th 2019 (Above)

A12 & A144 Turn - Traffic Flow February 25th 2019 (Below)

